



This map shows all category 1 to 5 hurricanes whose centers have passed within 10 nautical miles of the state's boundary during the period 1851 to 2005.













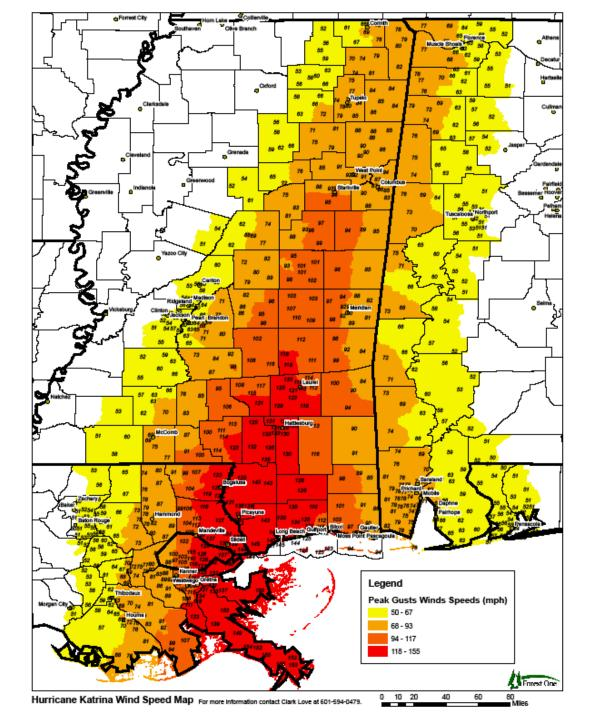
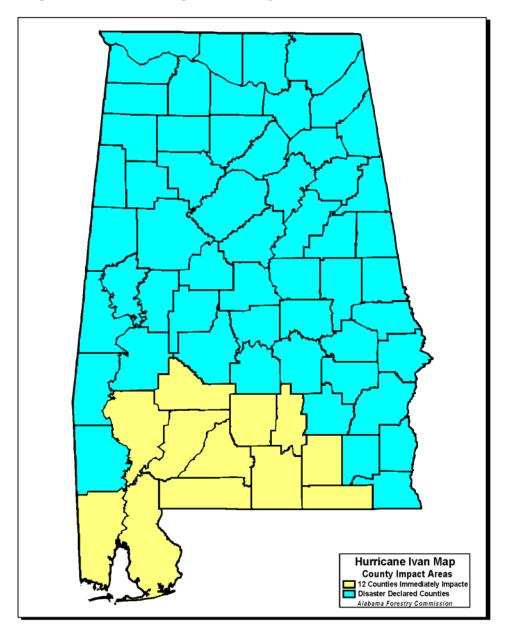


Figure 1: Hurricane Ivan Timber Damage Assessment Area Map



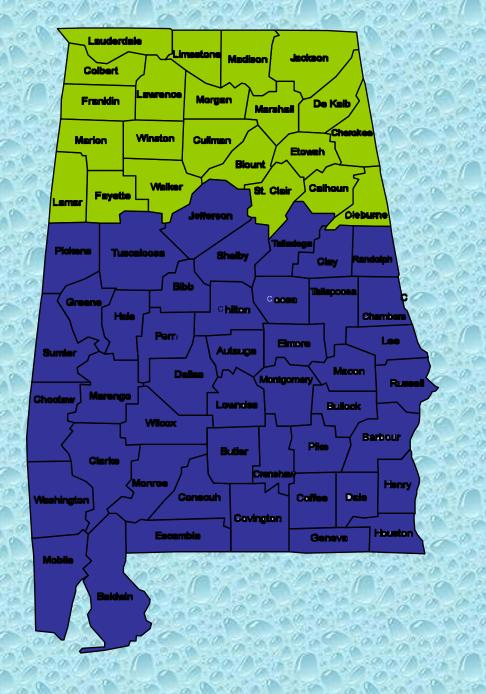
• Ivan in 04

Hurricane Recovery in Alabama Assisting Forest Landowners

Emergency Watershed Protection (EWP) Downed Timber/Debris Removal Program

April 15, 2008





Hurricane Dennis -**FEMA** Designated counties for debris removal and emergency protective measures

Source: Disaster Summary for FEMA-1593-DR



Hurricane KatrinaFEMA Designated counties for Disaster Assistance

Source: Disaster Declaration FEMA-1605-DR



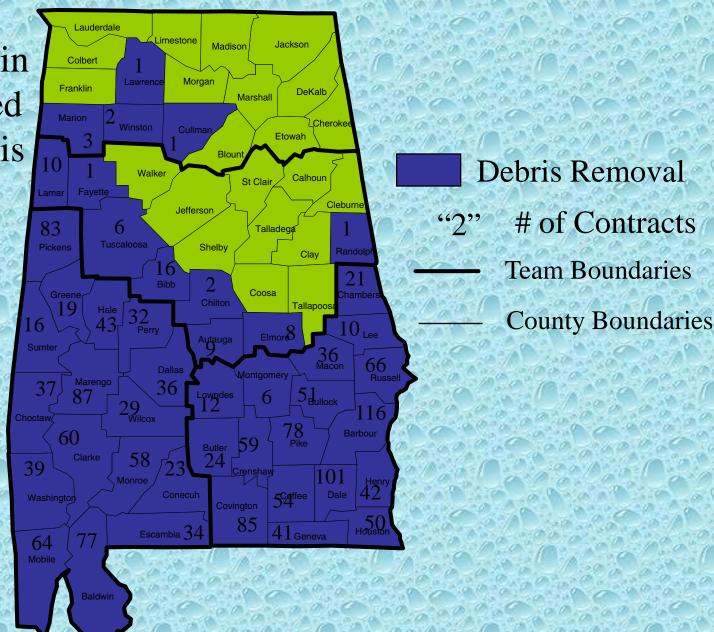
2005 HurricanesFEMA Designated counties

Sources:

FEMA-1593-DR (Dennis)

FEMA-1605-DR (Katrina)

Counties
participating in
EWP Downed
Timber/Debris
Removal

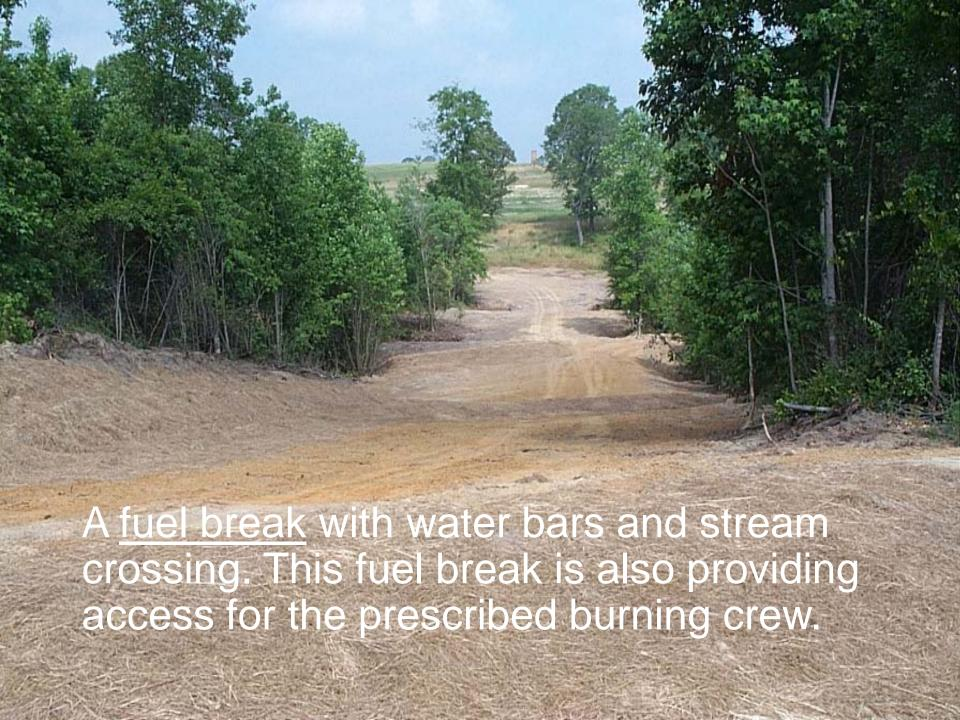


AL EWP Debris Removal

Item	Completed	Remaining Work	Total
Acres	322,000	165,000	467,000
# of Contracts	945	711*	1656
Dollars	\$9,050,000	\$6,450,000	\$15,500,000

^{*} Some are partially complete









Certified Burn Manager Workshops





Preventive Measures

Encourage Longleaf Pine Restoration



The Longleaf pine historic range covers most of the hurricane prone areas in Alabama.

Preventive Measures

- Encourage Longleaf Pine Restoration
- Assist with forest roads and stream crossings
- Encourage the development of biomass markets NOW, in the hurricane alleys

Others Concerns from LA & MS

- Workman Compensation Insurance increased, can the Federal Gov. create an umbrella coverage plan?
- Timber ownership hard to distinguish due to obliterated property lines
- How to market downed timber?

