East Shore Fuels Reduction Project Collaboration







Flathead National Forest Swan Lake Ranger District










Unique Features

- Scenic Background & Views of Flathead Lake
- Bear Dance Picnic Site
- Water Use Domestic & Agriculture
- Agriculture Cherry Orchards
- Recreation (Hiking, Hunting, Horseback Riding, ATV & Snow-mobile Use, Rock Climbing, Berry Picking, Firewood Gathering, etc.)
- Research Natural Area RNA
- Existing Large Old Ponderosa Pine and Larch







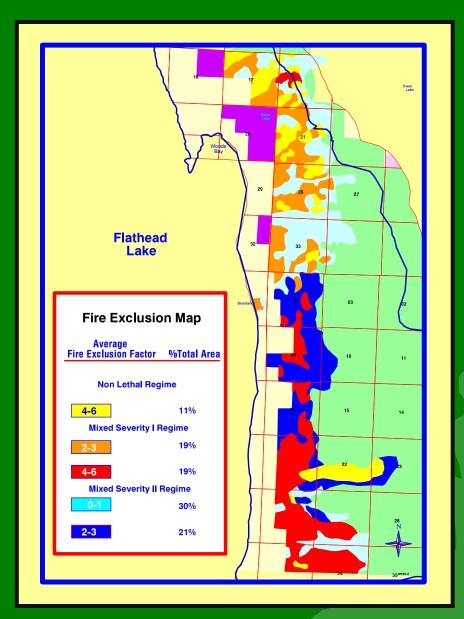








Fire Exclusion Factor

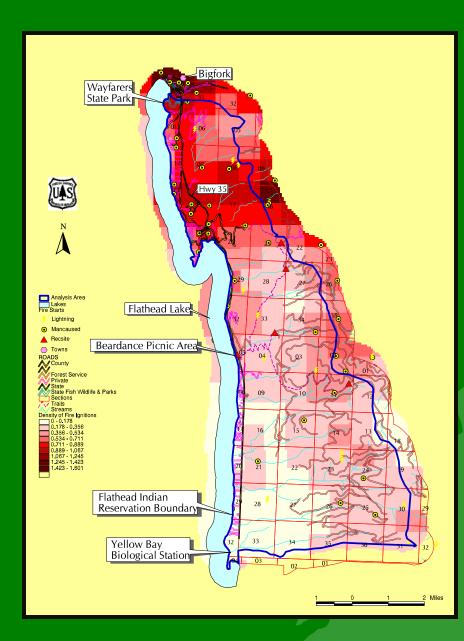




Population Density

Wayfarers State Park Analysis Area Hwy 35 Recsite Towns ROADS County Forest Service Private ✓ State State Fish Wildlife & Parks Sections Trails Lakes Streams Population Density 2000 CPRSHS A - 0 People / Sq. Mile C - 2-5 People / Sq. Mile D - 6-25 People / Sq. Mile F - 26-100 People / Sq. Mile F - 26-100 People / Sq. Mile Swan Lake G -> 300 People / Sq. Mile 28 Reservation Boundary Yellow Bay Biological Station

Fire Ignition Density






Crown Fire Potential

Probability of Severe Fire Fx




















Dry-Site Restoration



Before Treatment




After Treatment


Thin-From-Below Treatment



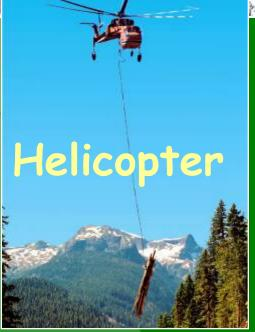
Before Treatment



After Treatment



Product Removal

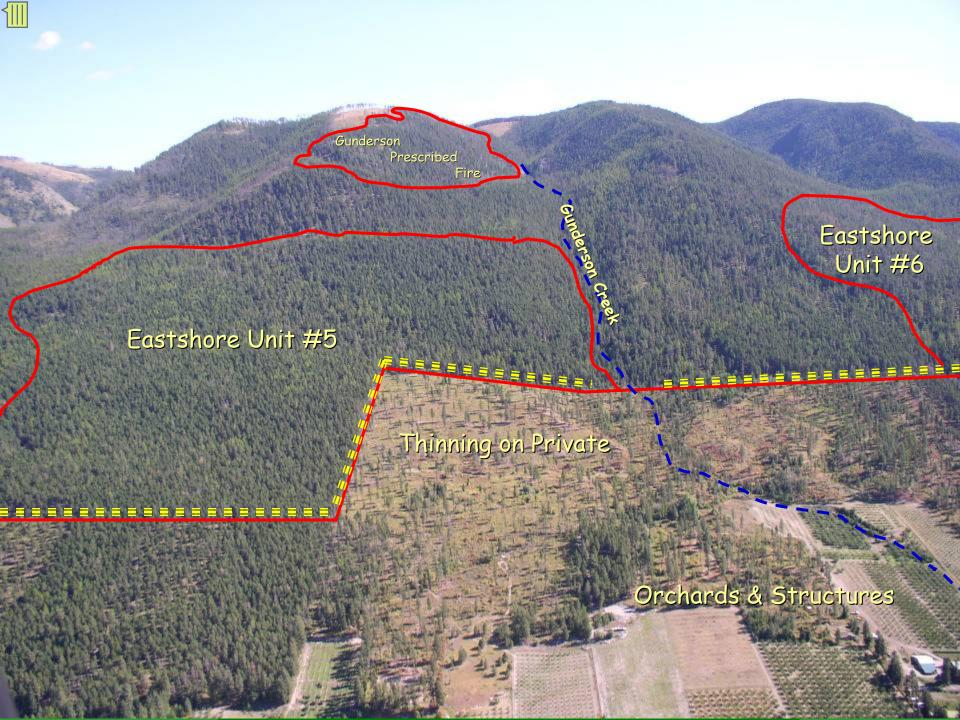


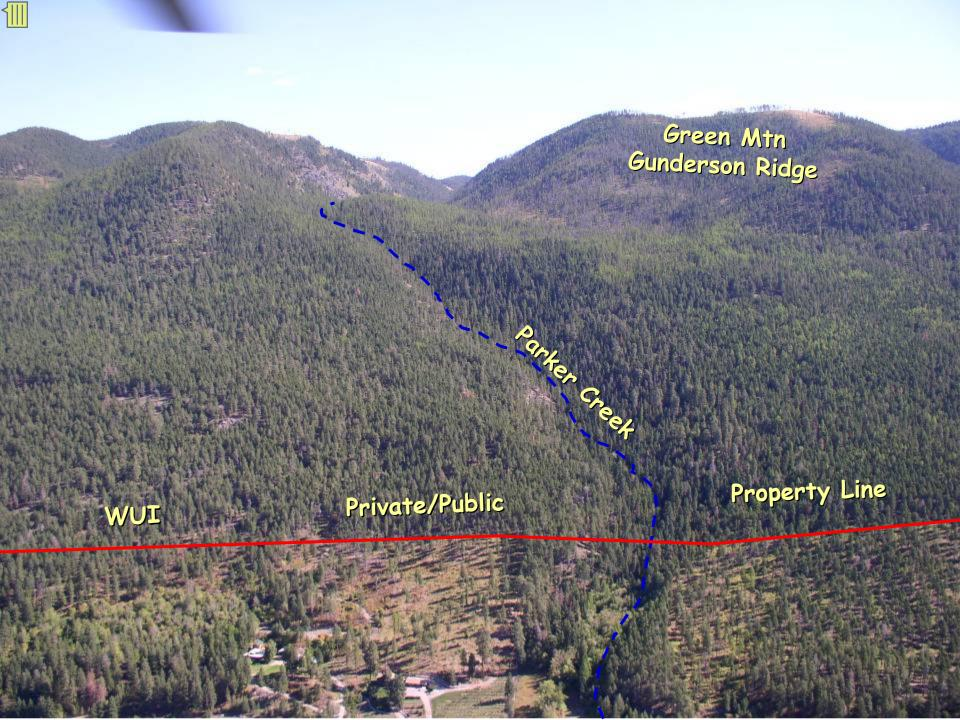


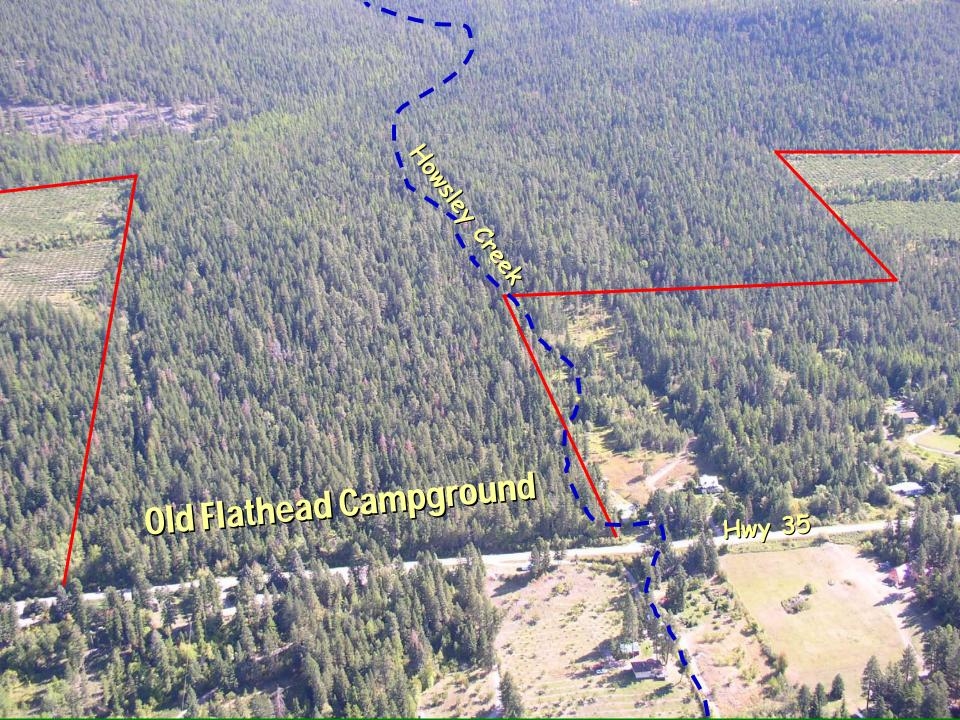
Project Objectives

- Reduce Risk of Fires to Life & Property
- Treat Stands with Insect and Disease Mortality and/or, at High Risk of Crown Fire, to Protect Large PP & L Trees
- -Re-introduce Fire to Dry-Site Ecosystems
- Support Public Education & Group Cooperation
- Contribute to Local Economy
- -Re-connect with neighbors across the fence









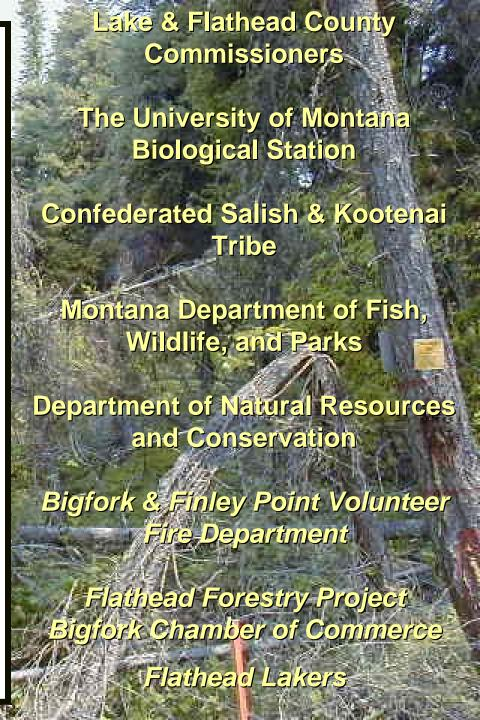
FIRE-WISE


Associated with the

East Shore (of Flathead Lake)
Fuels Reduction Proposal
Swan Lake Ranger District
Flathead National Forest



A LANDOWNERS' GUIDE FOR FIRE PREPAREDNESS ON BOTH SIDES OF THE FENCE





















Adjacent Landowner Supports Project





- The 3 minimum requirements for a CWPP as described in the HFRA are:
- Collaboration: A CWPP must be collaboratively developed by local and state government representatives, in consultation with federal agencies and other interested parties.
- Prioritized Fuel Reduction: A CWPP must identify and prioritize areas for hazardous fuel reduction treatments and recommend the types and methods of treatment that will protect one or more at-risk communities and essential infrastructure.
- Treatment of Structural Ignitability: A CWPP must recommend measures that homeowners and communities can take to reduce the ignitability of structures throughout the area addressed by the plan.

- l. Convene Decision Wakers
- 2. Involve Federal Agencies

3. Engage Interested Parties


- 4. Establish a Community Base Map
- 5. Develop a Community Risk Assessment
- 6. Establish Community Priorities and Recommendations
- 7. Develop an Action Plan and Assessment Strategy
- 8. Finalize Community Wildfire Protection Plan

Collaboration: Why Spend the Time?

Collaboration will happen, with or without you.

HEADLINES:

In an August 28 letter to select Hyde Park residents, the Fire Department announced plans to thin trees on approximately 100 acres in three areas of city-owned open space. The thousands of hikers using the Dale Ball trails running through the project areas and the general public were not informed. The tree clearing plan is still draft and not widely available. A September 22 letter from the Fire Department's said, "we did rush forward and not involve the public as we should have. In our zeal to protect the City from wildland fire, we neglected to involve you."





Have a Plan

Say what you are going to do, and then do what you said you would do

Qualities of Good Objectives. Group objectives must be made up of certain attributes or they will not convey the necessary guidance. Good objectives must be informative and SMART. Objectives that are SMART are:

- •S Specific what will be accomplished, using limiting factors, and identifying the range of acceptable change from the present to the proposed condition.
- •M Measurable the present and proposed condition must be quantifiable and measurable.
- •A Achievable can be achieved within a designated time period.
- •R Related/Relevant related in all instances to the land use plan goals and relevant to current fire management practices.
- •T <u>Trackable</u> objectives must be trackable over time and must include a definite timeframe for achievement, monitoring, and

evaluation.



Project Decision Authority



The Healthy Forests Initiative and Healthy Forests Restoration Act

- •The Healthy Forests Initiative (HFI), introduced by President Bush on August 22, 2002, was designed to improve regulatory processes within federal agencies.
- •Covered activities include such things as prescribed burning and mechanical treatments to reduce forest fuels (FS CE #10).